

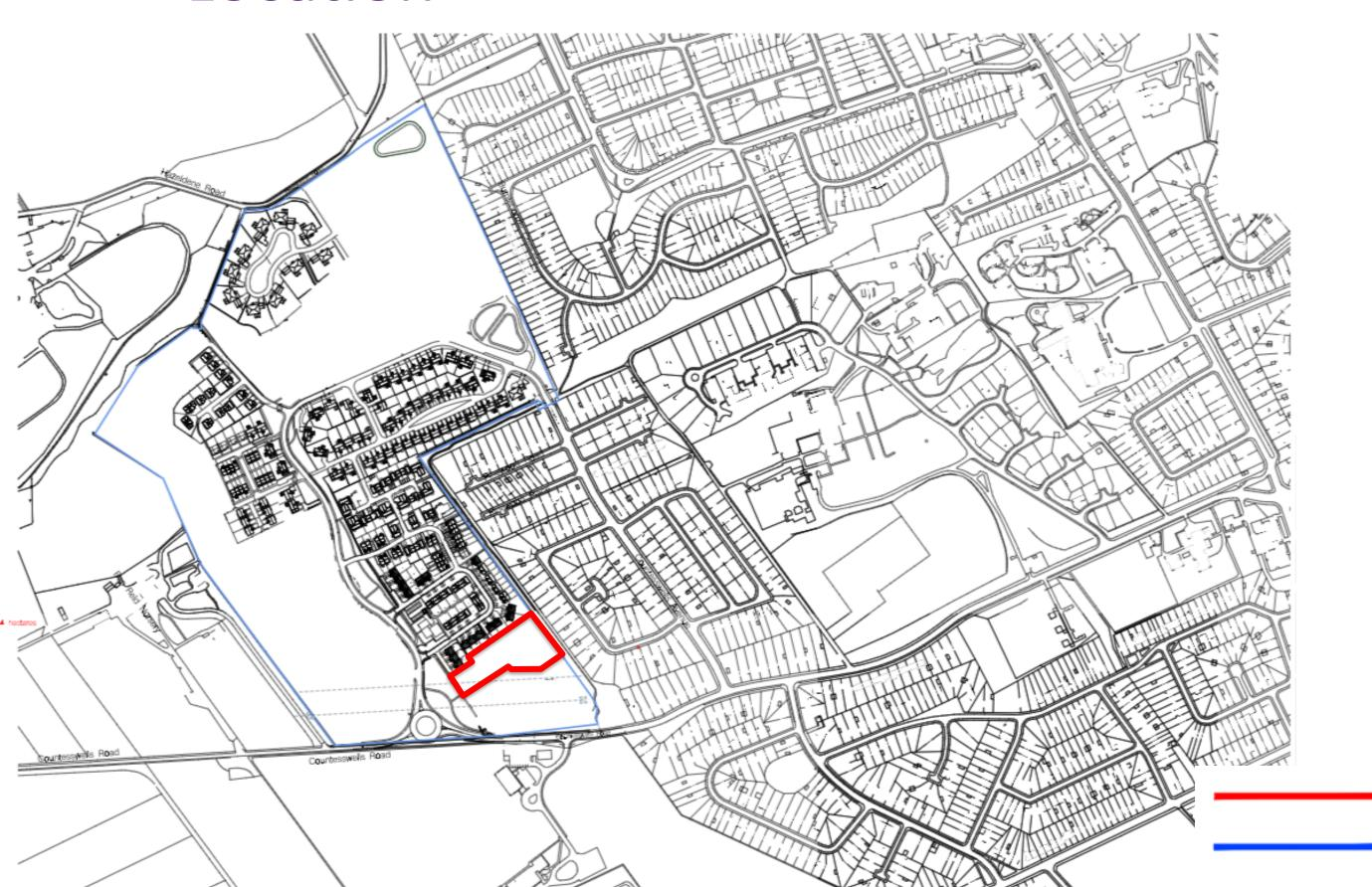
Planning Development Management Committee

Erection of 17no houses with associated landscaping, access and infrastructure

Area F3, Pinewood Site Adjacent To Countesswells Road

Detailed Planning Permission 211773/DPP

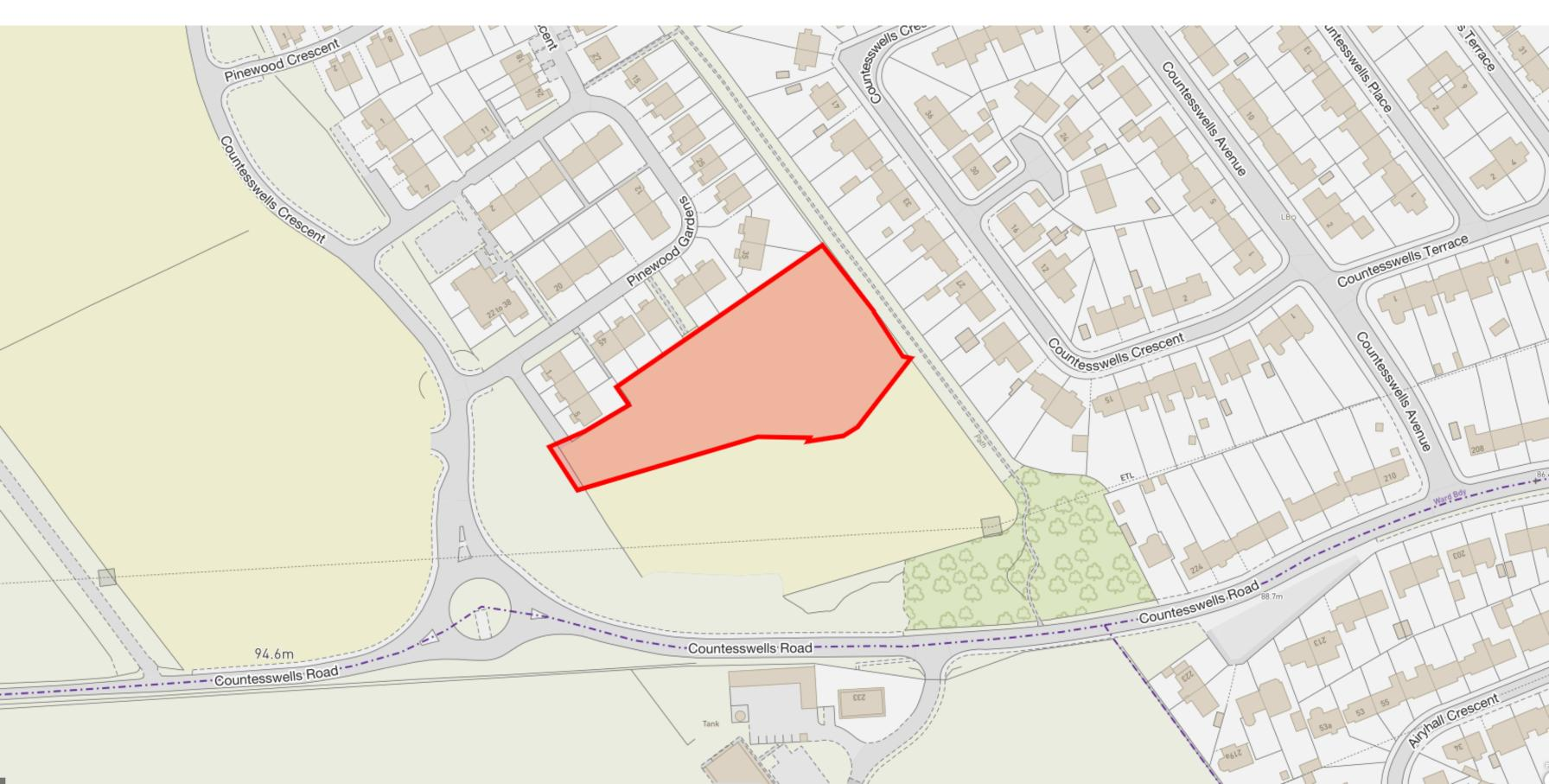
Location



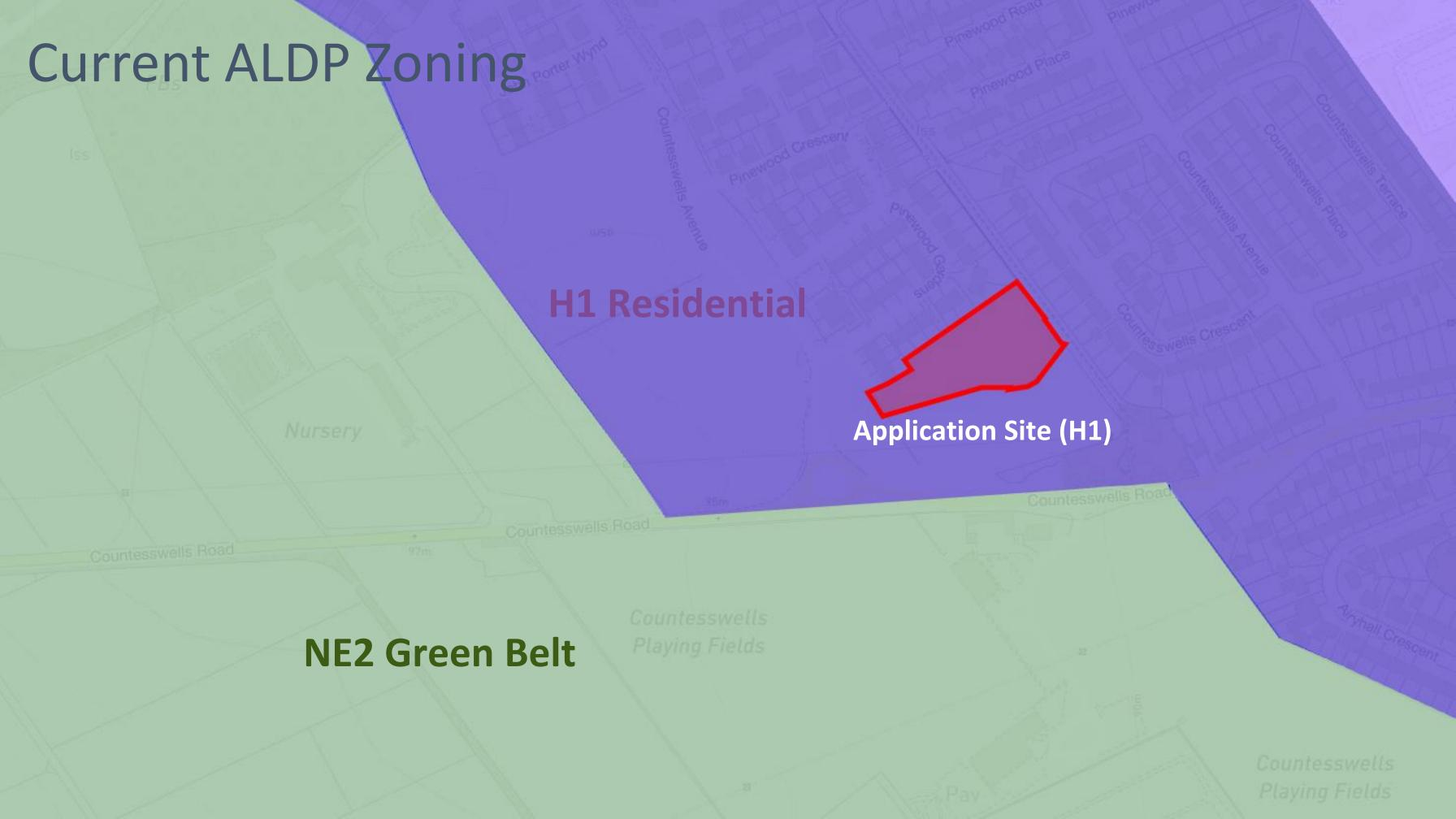
Application Site Boundary

Land also in the ownership - control of applicant

Location - GIS







Site Plan: Existing



Site Plan: Proposed



Site Plan: Proposed



Street Elevations: A-A





Street Elevations: B-B



PLOT 14

PLOT 15

PLOT 16

PLOT 17





